Preliminary Plat (PP) Development Application Checklist Subdivision and Master Planned Property



Digital Submittal:

Please follow the plan and document submittal requirements below. All files shall be uploaded in PDF format. Provide one (1) full-size copy of each required plan document file. Application forms and other written documents or reports should be formatted to 8.5 x 11. A digital submittal Key Code is required to upload your documents and will be provided by your coordinator. Files should be uploaded individually and in order of how they are listed on this checklist.

> -PA-Key Code: Project No.:

Submit digitally at: https://eservices.scottsdaleaz.gov/bldgresources/Cases/DigitalMenu

Minimum Submittal Requirements:

At your pre-application meeting, your project coordinator will identify which items indicated on this Development Application checklist are required to be submitted. A Development Application that does not include all items indicated on this checklist may be deemed incomplete until all items have been submitted. A Development Application is not complete until it is verified that the application meets the minimum submittal requirements for review and the application fee has been processed.

In addition to the items on this checklist and to avoid delays in the review of your application, all Plans, Graphics, Reports and other additional information that is to be submitted shall be provided in accordance with the:

- Requirements specified in the Plan & Report Requirements for Development Applications Checklist; and
- Design Standards & Policies Manual; and
- Requirements of Scottsdale Revised Code (including the Zoning Ordinance); and
- Stipulations, including any additional submittal requirements identified in the stipulations, of any Development Application approved that this application is reliant upon; and
- The city's design guidelines.

If you have any questions regarding the information above, or items indicated on this application checklist, please contact your project coordinator.

Name:

Phone Number: 480-312-

Coordinator e-mail:_

@scottsdaleaz.gov

Prior to application submittal, please research original zoning case history to find the original adopted ordinance(s) and exhibit(s) to confirm the zoning for the property. This will help to define your application accurately. Visit the city's Planning & Development Services Records Department for assistance: https://www.scottsdaleaz.gov/planning-development/records.

PART I GENERAL REQUIREMENTS				
Req'd	Rec'd	Description of Documents Required for Complete Application. No application shall be accepted without all items marked below.		
X		1. Preliminary Plat Application Checklist (this list)		
X		 2. Application Fee \$ (subject to change every July) 2a. Per Acre Fee \$ (subject to change every July) 2b. Other Fee \$ 		
		2c. Water Analysis Review Fee (for the Water Demand Exhibit - see Requirements) \$ <u>Total Fees</u> \$ (subject to change every June 2014)	uly)	
X		 3. Completed Development Application Form (form provided) The applicant/agent shall select a review methodology on the application form (Enhanced Application Review or Standard Application Review). If a review methodology is not selected, the application will be reviewed under the Standard Application Review methodology. 		
		4. Request to Submit Concurrent Development Applications (form provided)		
Planning and Development Services 7447 E. Indian School Road, Suite #105, Scottsdale, AZ 85251 • www.ScottsdaleAZ.gov				
Prelimir	nary Pla	at Development Application Checklist Page 1 of 8 Revision Date: 9/5/2	2024	

Preliminary Plat Development Application Checklist

		5. Letter of Authorization (from property owner(s) if property owner did not sign the application form)
		6. Affidavit of Authorization to Act for Property Owner (required if the property owner is a corporation, trust, partnership, etc. and/or the property owner(s) will be represented by an
		applicant that will act on behalf of the property owner. (form provided)
		7. Appeals of Required Dedications or Exactions (form provided)
		8. Commitment for Title Insurance – No older than 30 days from the submittal date (information provided)
		Include complete Schedule A and Schedule B.
		9. Legal Description: (if not provided in Commitment for Title Insurance)
		10. Results of ALTA Survey (The ALTA Survey shall not be more than 30 days old)
		11. Preliminary Plat Notification Affidavit (form provided)
		12. Request for Site Visits and/or Inspections Form (form provided)
		13. Addressing Requirements (form provided)
		14. Design Guidelines
		Design Standards and Policies Manual Environmentally Sensitive Land Ordinance
		Greater Phoenix Metro Green Infrastructure MAG Supplements
		Handbook
		The above reference design guidelines, standards, policies, and additional information may be found on the city's website at: <u>http://www.scottsdaleaz.gov/design</u>
		15. Public Participation Process Requirements (see Attachment A)
		16. Request for Neighborhood Group Contact information (form provided)
		17. Photo Exhibit of Existing Conditions: (form provided)
		See attached Existing Conditions Photo Exhibit graphic showing required photograph locations and numbers.
		18. Archaeological Resources (information packet provided)
		Cultural Resources Survey & Report
		Archaeology 'Records Check' Report Only
		Copies of Previous Archaeological Research
		19. Completed Airport Vicinity Development Checklist – Your property is located within the vicinity of the Scottsdale Municipal Airport (within 20,000-foot radius of the runway; information packet provided. Short Form
		Height Analysis (search "Notice Criteria Tool" on the FAA web page: https://oeaaa.faa.gov/oeaaa/external/portal.jsp)
		20. ESLO Wash Modifications Development Application (application provided) The ESLO Wash Modifications Development Application is to be submitted concurrently with this Preliminary Plat Application.
		PART II REQUIRED PLANS & RELATED DATA
Req′d	Rec'd	Description of Documents Required for Complete Application. All Plans, Building Elevations, Perspectives, and Details shall be black-line drawings of suitable quality for reproduction and without gray-tones or shading, except as otherwise noted. No application shall be accepted without all items marked below.
		21. Plan & Report Requirements for Preliminary Plat Application Checklist (form provided) and the Preliminary Plat Checklist Submittal Requirements (form provided)
Planning and Development Services 7447 E. Indian School Road, Suite #105, Scottsdale, AZ 85251 • www.ScottsdaleAZ.gov		
Prelimir	nary Plat	Development Application Checklist Page 2 of 8 Revision Date: 9/5/2024

	22. Application Narrative
	 The application narrative shall specify how the proposal separately addresses each of the applicable Development Review Board criteria. (Form provided)
	The application narrative shall provide an explanation and justification for any proposed amended development standard(s)
	 Historic Property. If the property is an existing or potential historic property, describe how the proposal preserves the historic character or compliance with property's existing Historic Preservation Plan.
	23. Proposed Development Standards / Amended Development Standards (Example provided) (Must adhere to the Maricopa County Recorder requirements)
	24. Proposed Covenants, Conditions, and Restrictions (CC&R'S)
	25. Proposed Development Agreement (shared facilities, etc.) (Must adhere to the Maricopa County Recorder requirements)
	 26. Context Aerial with the proposed site improvements superimposed Aerial shall not be more than 1 year old and shall include an overlay of the site plan showing lot lines, tracts, easements, street locations/names and surrounding zoning districts for a radius from the site of: 750-foot radius from site ¼-mile radius from site (lots greater than 1 acre) Othere
	Other: 27. Preliminary Plat
	28. Site Plan
	29. Preliminary Grading and Drainage Plan
	30. Open Space Plan (Site Plan Worksheet) (Example Provided)
	31. Site Cross Sections
	32. Construction Envelope Plan (ESL Areas)
	33. Natural Area Open Space Plan (ESL Areas)
	34. Topography and slope analysis plan (ESL Areas)
	35. Phasing Plan
	36. Landscape Plan (a gray-tone copy of the color Landscape Plan will not be accepted)
	37. Hardscape Plan (a gray-tone copy of the color Hardscape Plan will not be accepted)
	38. Parking Plan
	39. Parking Master Plan See the city's <u>Zoning Ordinance, Article IX</u> for specific submittal and content requirements for Parking Master Plan. The report must include all required exhibits.
	40. Pedestrian and Vehicular Circulation
	41. Bikeways & Trails Plan
	42. Wall Elevations and Details and/or Entry Feature Elevations and Details
	43. Community Features (mail kiosk, private street signs, etc.) Elevations and Details
	44. Exterior Lighting Site Plan (including exterior building mounted fixtures)
	45. Exterior Lighting Photometric Analysis
	46. Manufacturer Cut Sheets of All Proposed Lighting
Planning and Development Services 7447 E. Indian School Road, Suite #105, Scottsdale, AZ 85251 • www.ScottsdaleAZ.gov	
Preliminary	Plat Development Application Checklist Page 3 of 8 Revision Date: 9/5/2024

 47. Sensitive Design Concept Plan and Proposed Design Guidelines (Architectural, landscape, hardscape, exterior lighting, community) 48. Drainage Report See Chapter 4 of the city's <u>Design Standards & Policies Manual</u> for requirements for drainage reports. The report must include all r topography maps. Any advanced hydraulic or hydrologic models shall be incluin instructions) 49. Master Drainage Plan See the city's <u>Design Standards & Policies Manual</u> for specific suf for Master Drainage Report. The report must include all required topography maps and preliminary grading and drainage plans. See handout submittal instructions 50. Final Basis of Design Report for Water See the city's <u>Design Standards & Policies Manual</u> for specific suf for Basis of Design Report for Water. Must include preliminary do infrastructure, such as PRV and/or booster pump station with co connecting special infrastructure to closest R.O.W. point, if required report must include all required exhibits and plans. 	features, common structures, etc.) for specific submittal and content required exhibits, full color aerial, and uded (see handout submittal ubmittal and content requirements ed exhibits, full color aerial, bmittal and content requirements esign parameters of special onduit for fiber optic cable
 See Chapter 4 of the city's <u>Design Standards & Policies Manual</u> frequirements for drainage reports. The report must include all r topography maps. Any advanced hydraulic or hydrologic models shall be incluinstructions) 49. Master Drainage Plan See the city's <u>Design Standards & Policies Manual</u> for specific suffor Master Drainage Report. The report must include all require topography maps and preliminary grading and drainage plans. See handout submittal instructions 50. Final Basis of Design Report for Water See the city's <u>Design Standards & Policies Manual</u> for specific suffor Basis of Design Report for Water. Must include preliminary de infrastructure, such as PRV and/or booster pump station with co connecting special infrastructure to closest R.O.W. point, if required to connecting special infrastructure to closest R.O.W. point, if required to connecting special infrastructure to closest R.O.W. point, if required to connecting special infrastructure to closest R.O.W. point, if required to connecting special infrastructure to closest R.O.W. point, if required to connecting special infrastructure to closest R.O.W. point, if required to connecting special infrastructure to closest R.O.W. point, if required to connecting special infrastructure to closest R.O.W. point, if required to connecting special infrastructure to closest R.O.W. point, if required to connecting special infrastructure to closest R.O.W. point, if required to close the closest R.O.W. point, if required to close the c	equired exhibits, full color aerial, and uded (see handout submittal ubmittal and content requirements ed exhibits, full color aerial, bmittal and content requirements esign parameters of special onduit for fiber optic cable
See the city's <u>Design Standards & Policies Manual</u> for specific su for Master Drainage Report. The report must include all require topography maps and preliminary grading and drainage plans. • See handout submittal instructions 50. Final Basis of Design Report for Water See the city's <u>Design Standards & Policies Manual</u> for specific sul for Basis of Design Report for Water. Must include preliminary de infrastructure, such as PRV and/or booster pump station with co connecting special infrastructure to closest R.O.W. point, if requi	ed exhibits, full color aerial, bmittal and content requirements esign parameters of special onduit for fiber optic cable
 for Master Drainage Report. The report must include all require topography maps and preliminary grading and drainage plans. See handout submittal instructions 50. Final Basis of Design Report for Water See the city's <u>Design Standards & Policies Manual</u> for specific sulfor Basis of Design Report for Water. Must include preliminary de infrastructure, such as PRV and/or booster pump station with co connecting special infrastructure to closest R.O.W. point, if required	ed exhibits, full color aerial, bmittal and content requirements esign parameters of special onduit for fiber optic cable
See the city's <u>Design Standards & Policies Manual</u> for specific sul for Basis of Design Report for Water. Must include preliminary de infrastructure, such as PRV and/or booster pump station with co connecting special infrastructure to closest R.O.W. point, if requi	esign parameters of special onduit for fiber optic cable
51. Final Basis of Design Report for Wastewater See the city's <u>Design Standards & Policies Manual</u> for specific sub Design Report for Wastewater. Must include preliminary design p such as sewer lift station with conduit for fiber optic cable conne R.O.W. point, if required to serve the development. The report m plans.	parameters of special infrastructure, ecting special infrastructure to closest
52. Fire Flow Test	
 53. Conduit Plan Show two, two-inch conduit locations from the existing adja booster pump or sewer lift station. 	acent street right-of-way to the
 54. Water Sampling Station Show location of sample stations on the preliminary plat. 	
55. Approval For Fountains Or Water Features from the Water Con Please contact Water Resources at 480-312-5650, waterconserve • ① copy of the approval from the Water Conservation Official	vation@scottsdaleaz.gov
 56. Transportation Impact & Mitigation Analysis (TIMA) (information Please review the city's Design Standards & Policies Manual and Mitigation Analysis Requirements provided with the application of requirements. The report must include all required exhibits, and Category 1 Study Category 2 Study Category 3 Study 	Transportation Impact and material for the specific
 57. Native Plant Submittal (information provided): (Aerial with site plan overlay to show spatial relationships o significant concentrations on vegetation to proposed develor See Sec. 7.504 of the Zoning Ordinance for specific submittation 	opment)
58. Revegetation Site Plan, including Methodology and Techniques	S
Planning and Development Serve 7447 E. Indian School Road, Suite #105, Scottsdale, AZ 85251 • V Preliminary Plat Development Application Checklist Page 4 of 8	

		59. Landform Types Maps
		60. Cuts and Fills Site Plan
		61. Cuts and Fills Site Cross Sections
		62. Composite Factors Map
		63. Unstable Slopes / Boulders Rolling Map
		64. Geotechnical Report
		65. Bedrock & Soils Map
		66. Conservation Area, Scenic Corridor, Vista Corridor Plan
		67. Other:
		PART III – SAMPLES & MODELS
Req'd	Rec′d	Description of Documents Required for Complete Application. No application shall be accepted without all items marked below.
		68. Paint Color Drawdowns (digital images):
		• 1 set of 5" x 7" (minimum size) of each paint color and material identification names and numbers.
		69. Exterior Building Color & Material Sample Board(s):
		 A digital photo of the sample drawdowns is required for 1st submittal. Actual sample board must be submitted prior to DRB Hearing. 8-1/2" x 14" material sample board(s) The material sample board shall include the following:
		 A color elevation of one side of the building 3" x 3" Glass samples mounted on the board with reflectivity identify 3" x 3" of each the building materials mounted on the board (i.e. split face CMU, Stucco, EIFS, etc.) 2"x 2" of proposed paint colors All material manufacture names and material identification names and numbers shall be keynoted on the individual materials and the elevation.
		70. Other:
		PART IV – SUBMITTAL OF THE DEVELOPMENT APPLICATION
Req'd	Rec'd	Description of Documents Required for Complete Application. No application shall be accepted without all items marked below.
		71. Notify your coordinator by e-mail after you have completed your submittal.
X		72. Submit all items indicated on this checklist pursuant to the submittal requirements.
		73. Submit all additional items that are required pursuant to the stipulations of any other Development Application upon which this application is reliant.
Prelimii	nary Pla	Planning and Development Services 7447 E. Indian School Road, Suite #105, Scottsdale, AZ 85251 • www.ScottsdaleAZ.gov t Development Application Checklist Page 5 of 8 Revision Date: 9/5/2024

Preliminary Plat Development Application Checklist

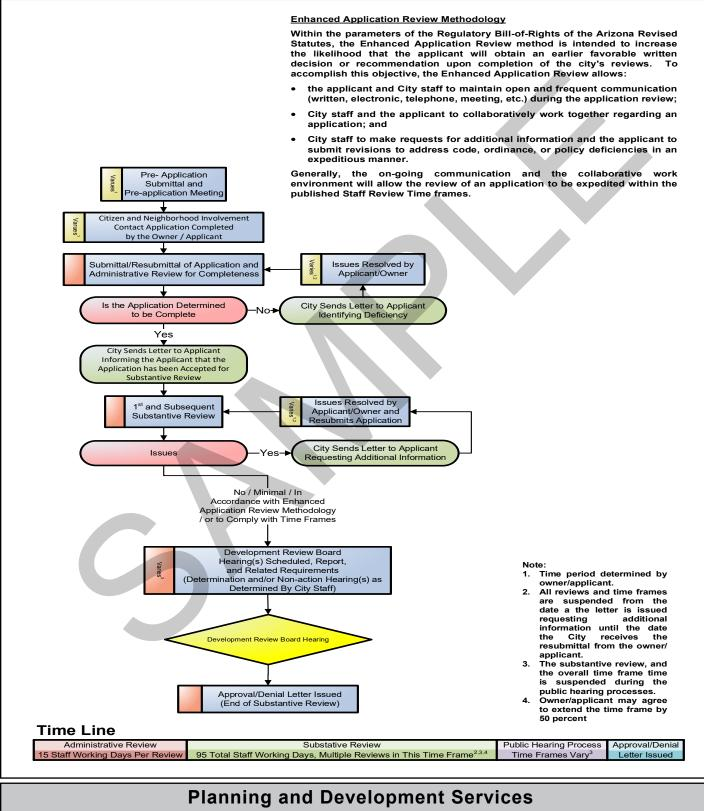
	 74. Delayed Submittal. Additional copies of all or certain required submittal indicated items above will be require at the time your project coordinator is preparing the public hearing report(s). Your project coordinator will request these items at that time, and they are to be submitted by the date indicated in the request. 	
	75. Other	
	76. If you have any questions regarding this application checklist, please contact your Project Coordinator.	
	Coordinator Name (print): Phone Number: 480-312	
	Coordinator e-mail:@scottsdaleaz.gov Date:	
	Coordinator Signature:	
	If the Project Coordinator is no-longer available, please contact the Current Planning Director at the phone number in the footer of this page if you have any question regarding this application checklist.	
	Required Notice Pursuant to A.R.S. §9-836, an applicant/agent may request a clarification from the city regarding an interpretation or application of a statute, ordinance, code or authorized substantive policy, or policy statement. Requests to clarify an interpretation or application of a statute, ordinance, code, policy statement administered by the Planning and Development Services, including a request for an interpretation of the Zoning Ordinance, shall be submitted in writing to the One Stop Shop to the attention of the Planning and Development Services Jincluding and Development Services One Stop Shop, or from the city's website: http://www.scottsdaleaz.gov/planning-development/forms Planning and Development Services One Stop Shop	
	7447 E. Indian School Rd, Suite 105 Scottsdale, AZ 85251	
	Phone: (480) 312-7000	
Planning and Development Services		
	7447 E. Indian School Road, Suite #105, Scottsdale, AZ 85251 • www.ScottsdaleAZ.gov	
Preliminary	Plat Development Application Checklist Page 6 of 8 Revision Date: 9/5/2024	

Development Application Process

Enhanced Application Review

Development Review (DR & PP)





7447 E. Indian School Road, Suite #105, Scottsdale, AZ 85251 • www.ScottsdaleAZ.gov

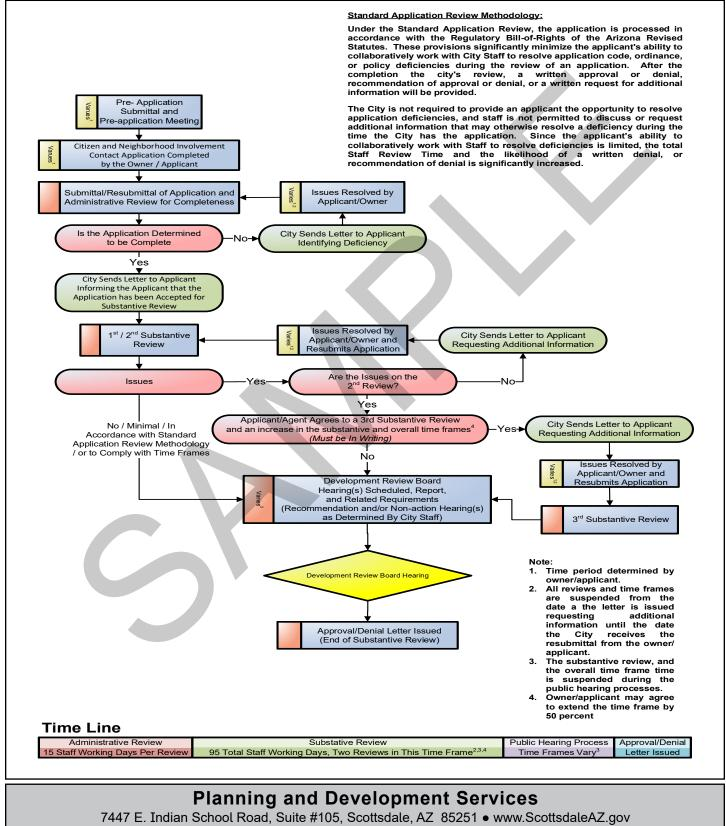
Page 7 of 8

Development Application Process

Standard Application Review

Development Review (DR & PP)





Public Participation

- DR - PP



Public participation ensures early notification and involvement prior to formal application submittal, which is an integral component of Scottsdale's public hearing process.

X Step 1: Complete Neighborhood Involvement Outreach

Hold a minimum of 1 Open House Meeting prior to formal application submittal

- Send open house invite via 1st Class Letter to property owners & HOAs within 750', to the city's interested parties list, and to the city project coordinator. Invitations need to be sent at least 10 calendar days prior to the open house meeting, and include the following information:
 - Project request and description
 - Pre-application number (xx-PA-xxxx)
 - Project location (street address)
 - Size (e.g. Number of Acres of project, Square Footage of Lot)
 - o Zoning
 - Applicant and city contact names, phone numbers, and e-mail addresses
 - Scheduled open house(s) including time, date, and location
- Post **Project Under Consideration** sign at least 10 calendar days prior to your Open House Meeting (See Project Under Consideration (White Sign) posting requirements)
- E-mail open house information to the project coordinator and to: planninginfo@scottsdaleaz.gov
- Provide sign-in sheets and comment sheets at the open house meeting
- Avoid holidays, weekends, and working hours
- Maintain contact with neighbors during the process and make as many contacts that are warranted to achieve productive neighborhood involvement
- Hold additional open house meetings as necessary to ensure public participation

- OR -

Complete Neighborhood Notification Outreach


- Mail Neighborhood Notification 1st Class Letter to property owners & HOAs within 750', the city's standard interested parties list, and to the city project coordinator at least 10 calendar days prior to formal application submittal (include the following information):
 - Project request and description
 - Pre-application number (xx-PA-xxxx)
 - Project location (street address)
 - Size (e.g. Number of Acres of project, Square Footage of Lot)
 - o Zoning
 - Conceptual site plan/elevations
 - Applicant and city contact names and phone numbers

X Step 2: Document your Project Notification efforts as follows:

- Provide a list of names, phone numbers/addresses of contacted parties
- Provide a map showing where notified neighbors are located
- Provide the dates contacted, and the number of times contacted
- Indicate how they were contacted (e.g. letter, phone call). If certified mail was used, provide receipts of delivery
- Provide copies of letters or other means used to contact parties
- Provide originals of all comments, letters, and correspondence received

Public Participation

- DR - PP



Public participation ensures early notification and involvement prior to formal application submittal, which is an integral component of Scottsdale's public hearing process.

City will post public hearing sign notices and provide other public notification

- Mailing out postcards to property owners within 750 feet
- Posting case information on the city website
- Posting on social media
- Sending to e-mail subscribers